


Create Blog | Sign In

aggregät 4/5/6

space|media|geography|technology|architecture





(via <u>CNN</u> and <u>Bio Mapping.net</u>) Posted by enrique at <u>10:21 AM</u> <u>1 comments</u>

Labels: <u>geography</u>, <u>space</u>, <u>technology</u>

05/13/2007 - 05/20/2007

Home

04/08/2007 - 04/15/2007

Subscribe to: Posts (Atom)


This content © Enrique Gualberto Ramirez, All Rights Reserved

Welcome

You have arrived at a site that has no qualms about the messy connections between spatial practice, cultural criticism, technology studies, art history, architecture, and other realms. Yet this location was conceived under the sign of big "A" architecture. It is maintained by an architecture historian who has difficulty staying within the circumscribed realms of history and theory. Although a visitor will encounter detours and conurbations that may deviate away from issues about the built environment, it must be noted that this site embraces the totality that architecture represents.

Contact Me

A Slightly Different Point of View




A picture taken from a captured V2 rocket, 105 km above the Earth in 1946.

About the Title ...

The Aggregät-4 (or A4) was one of many designations for the V2 rocket, the world's first ballistic missile capable of delivering a warhead. The name is also a not-so-subtle nod to a book that has no qualms about the messy interweavings of architecture, space, media, cultural criticism, technology. As with other texts, sites, and works, the *rakete* becomes the guiding spirit for this website. The subsequent numbers ("5" and "6") denote a continuity ... an idea that the invocation of the A4 will have relevance in the future (or one hopes).

Everything Moves (ahem, Flows) Through an Element of the Built Environment



Claude-Nicolas Ledoux (1736-1806), Project For the Ideal City of Chaux (1804)

07 16:08